



Proposed Amendments to Volume 2 Maps of the Draft Clare County Development Plan 2023-2029

This document sets out the proposed amendments to Volume 2 Maps. Proposed additions to the text are set out in green font (sample), proposed deletions are indicated in red font with a strike through the text (sample) and

amendments to features represented on the map are identified with a black circle/oval (sample O).

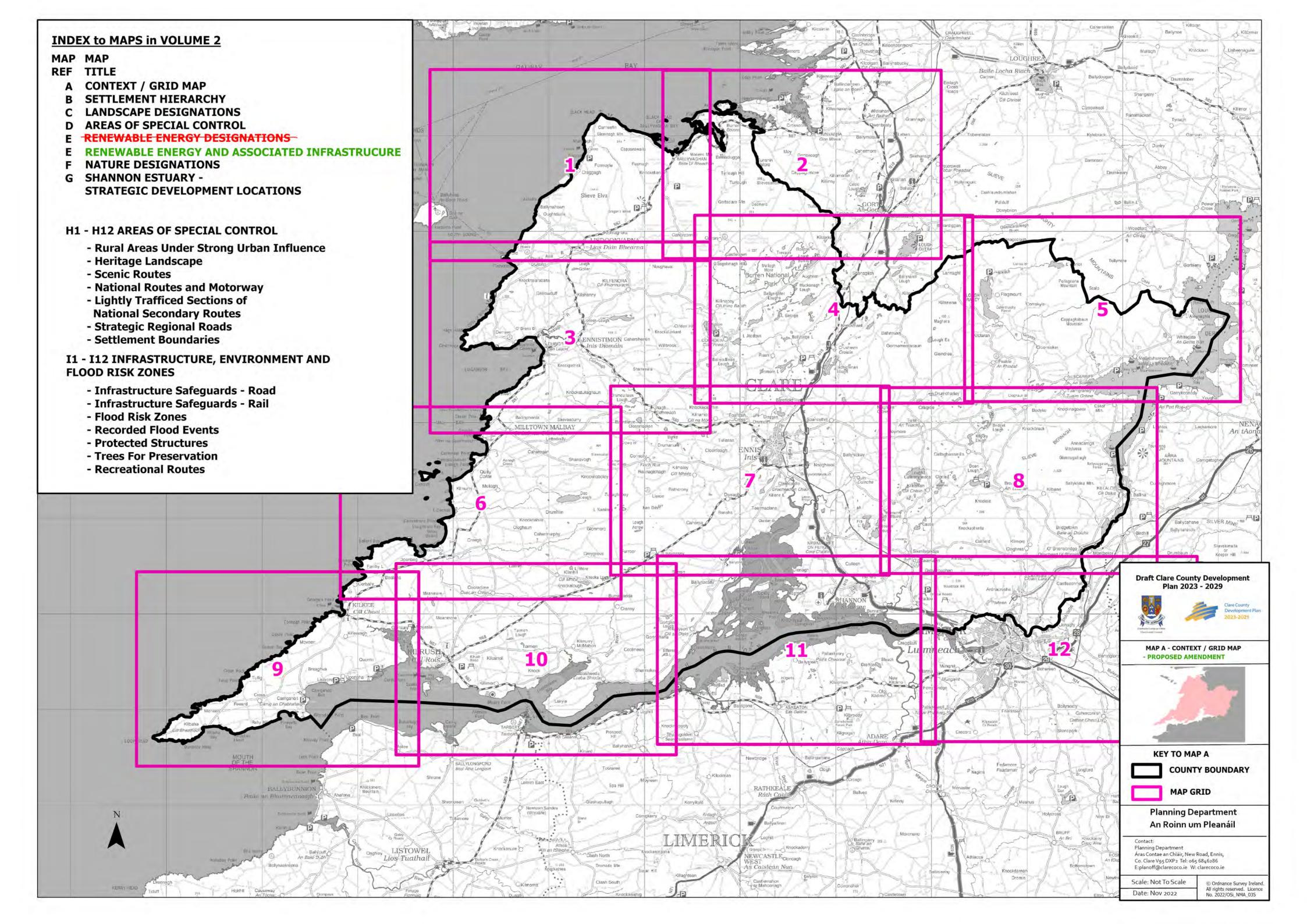
The following maps have no proposed amendments and are not included in this document:

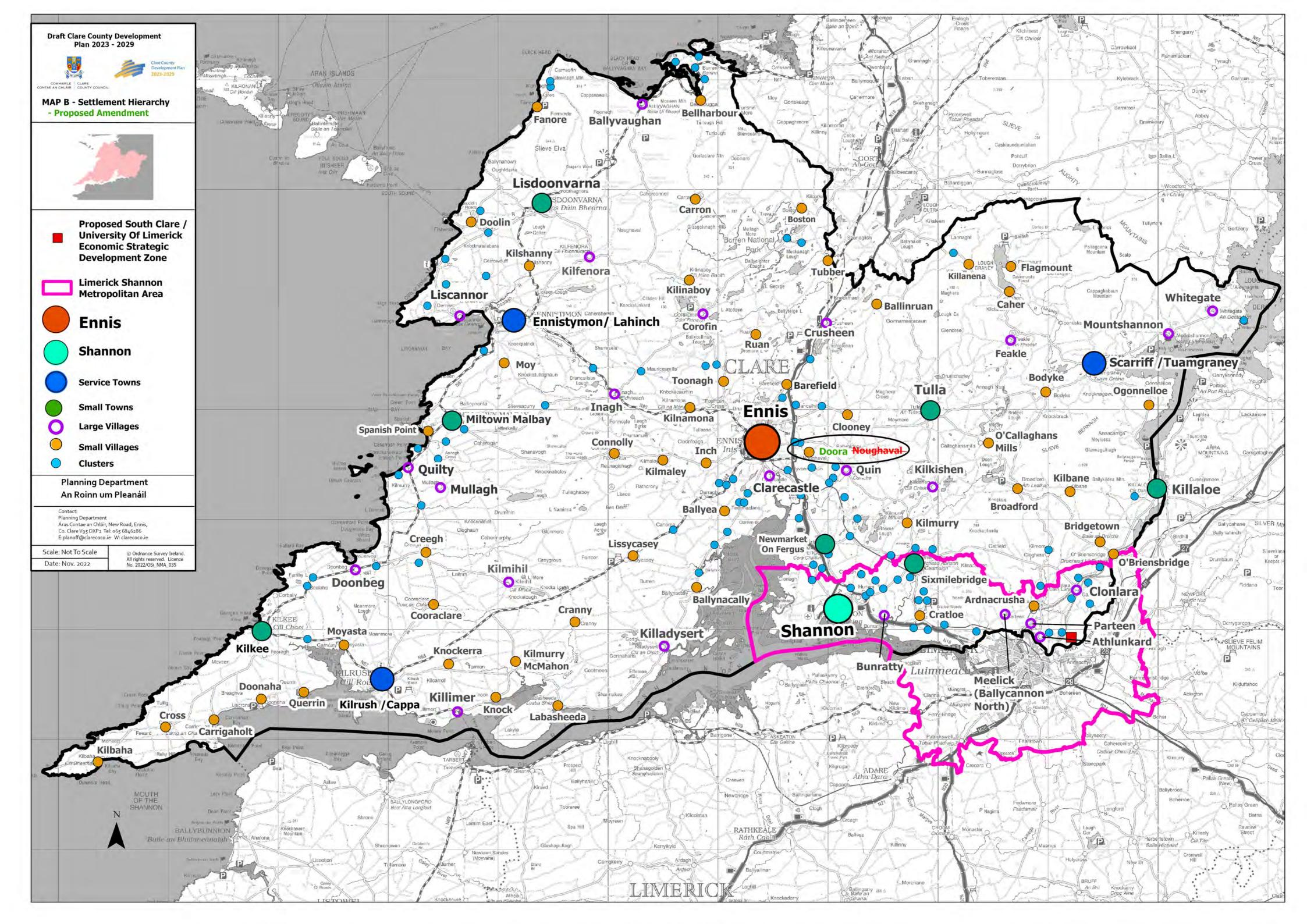
Areas of Special Control – Maps H2, H4, H5, H11, H12 Infrastructure, Environment and Flood Risk Zones – I1, I2, I4, I7, I10, I11, I12

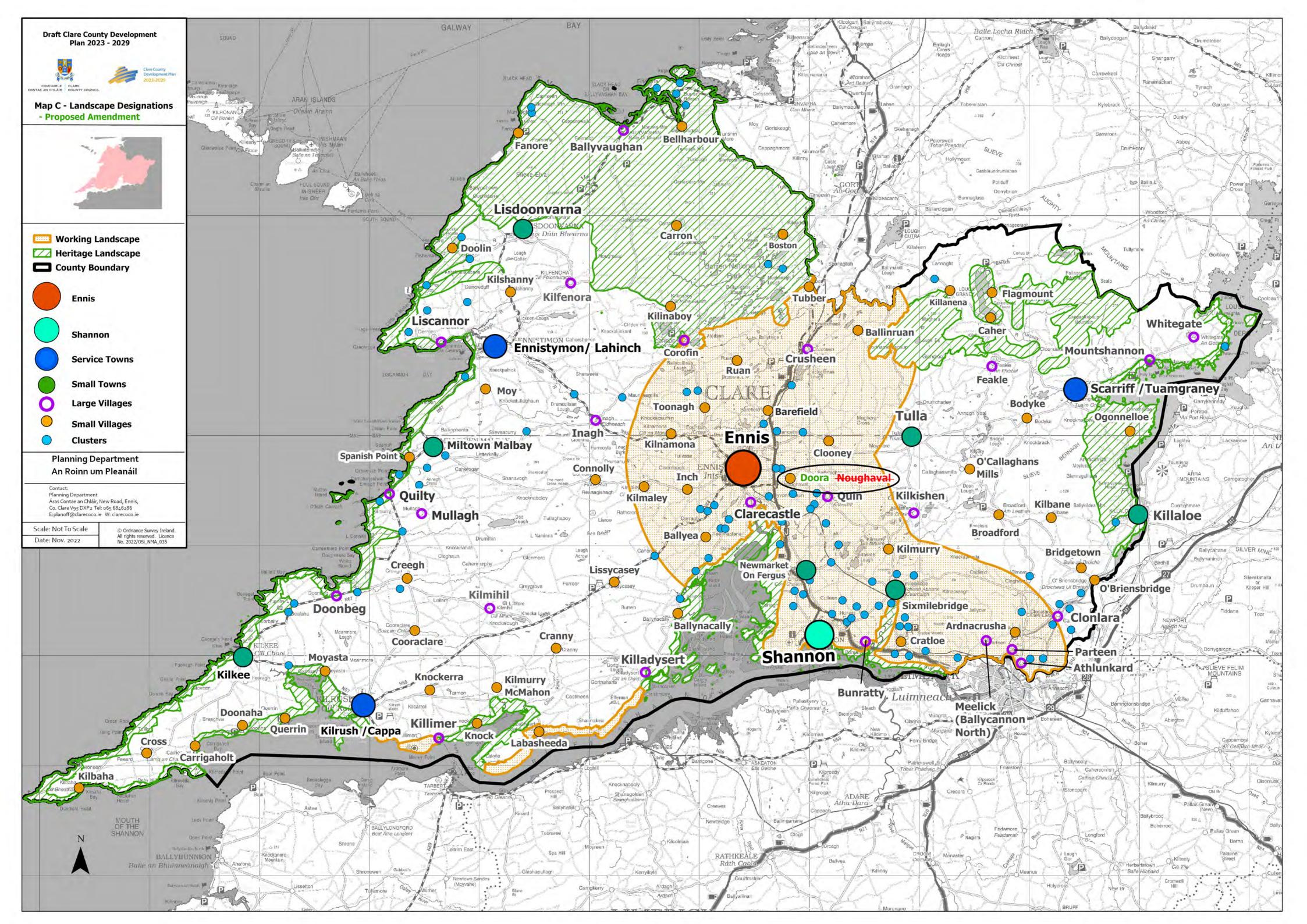
Note: Volume 2 Maps should be read in conjunction with the written volumes of the Draft Clare County Development Plan 2023-2029.

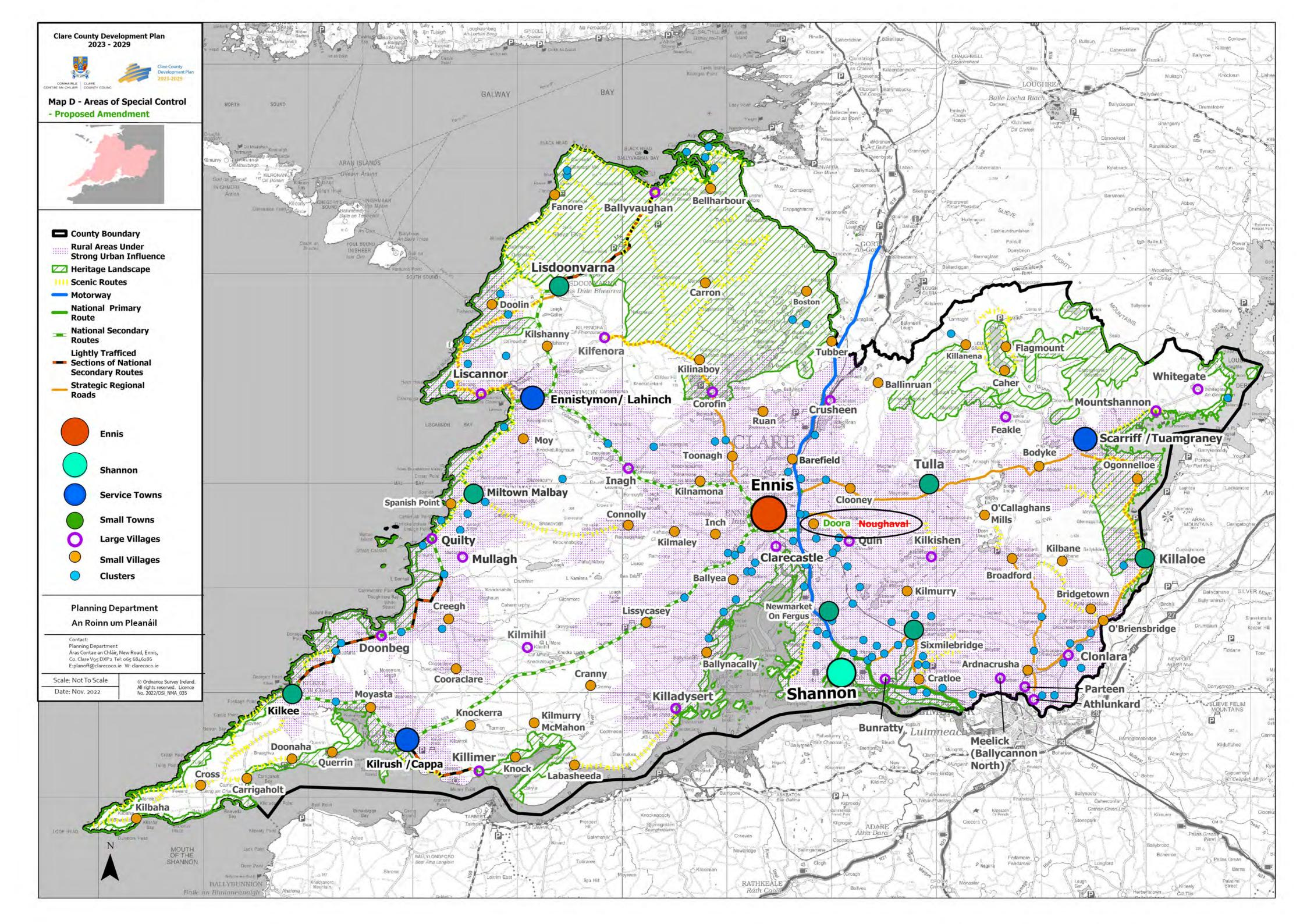
Volume 2 Maps

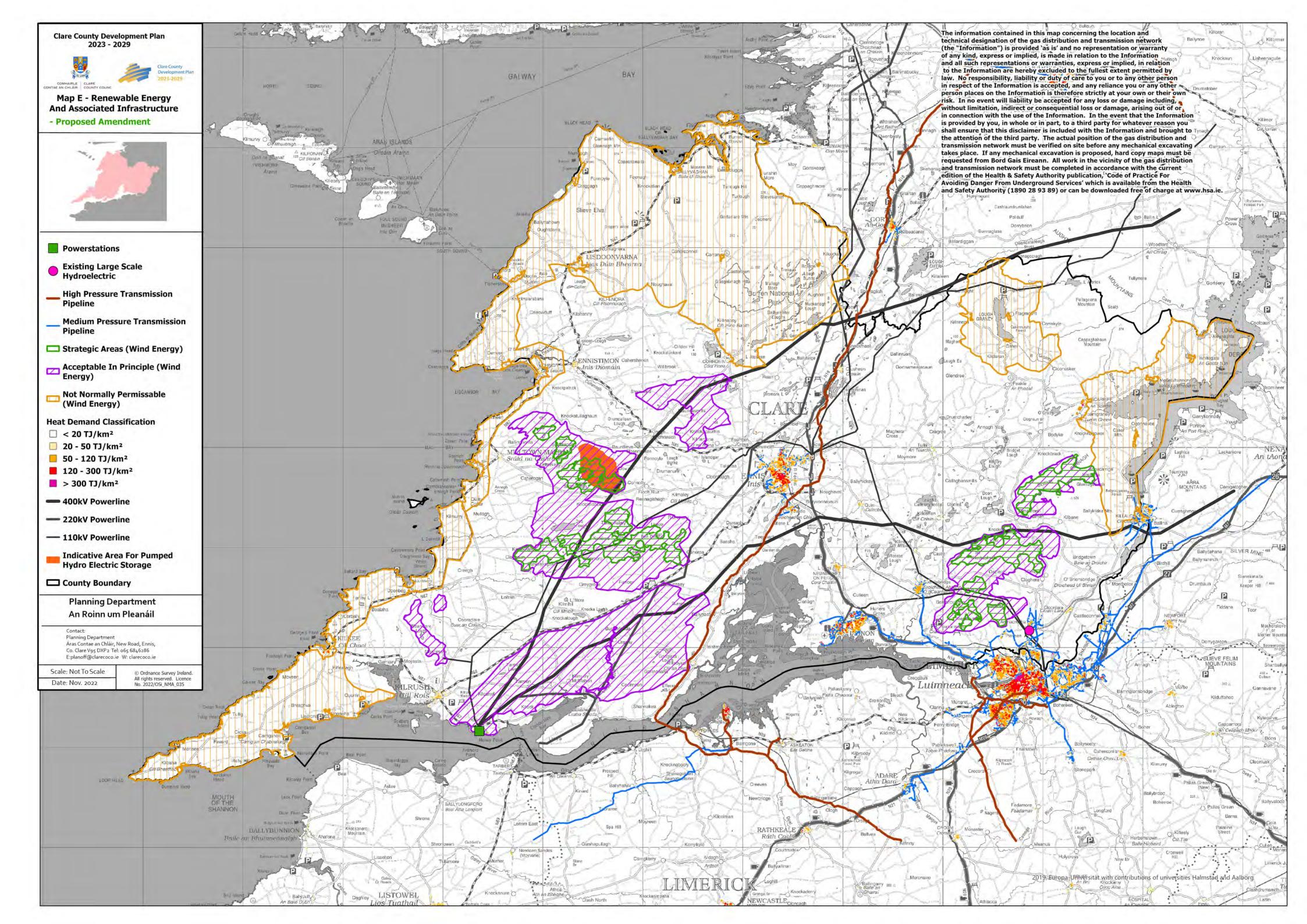
_Draft Clare County Development Plan 2023-2029

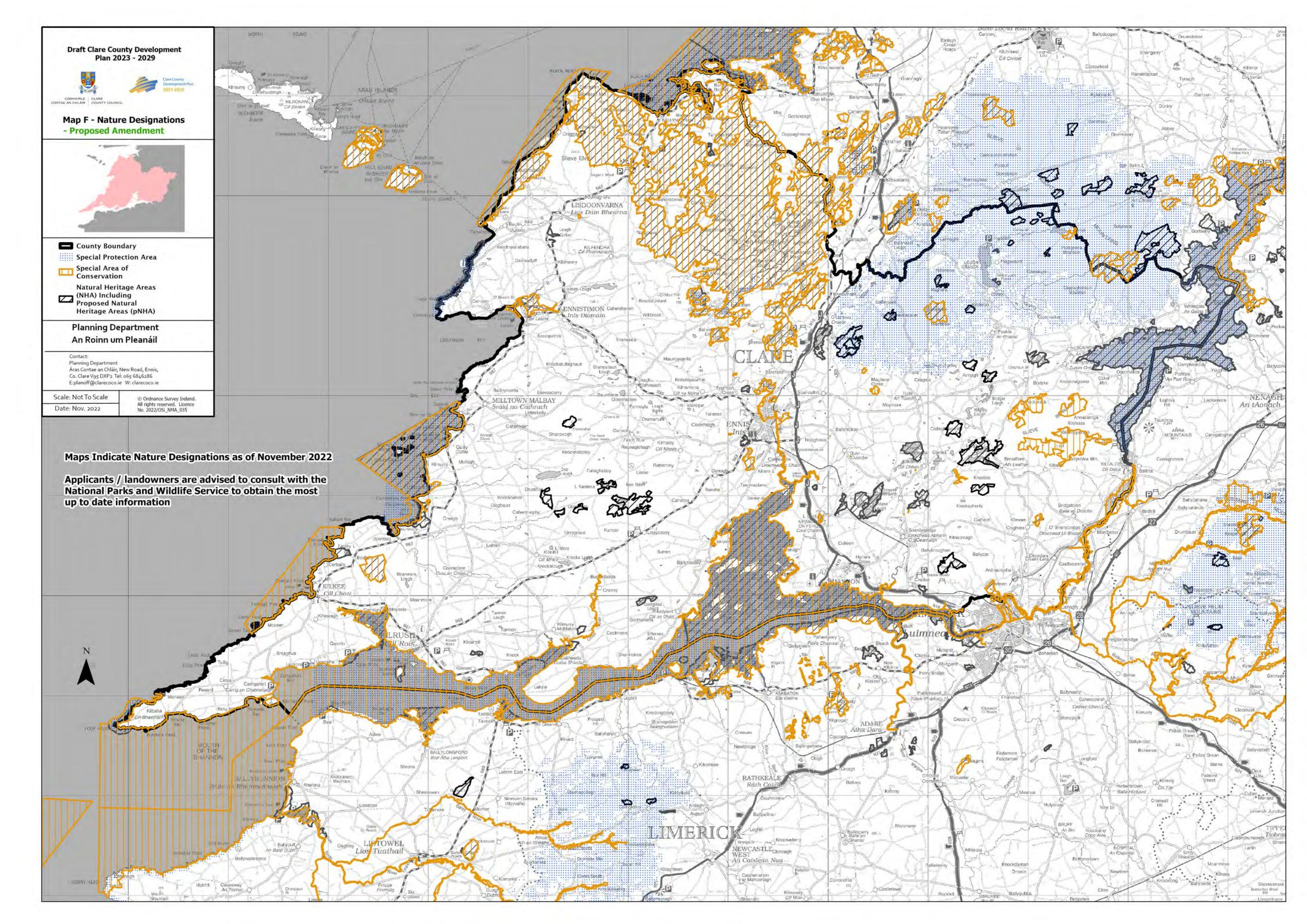


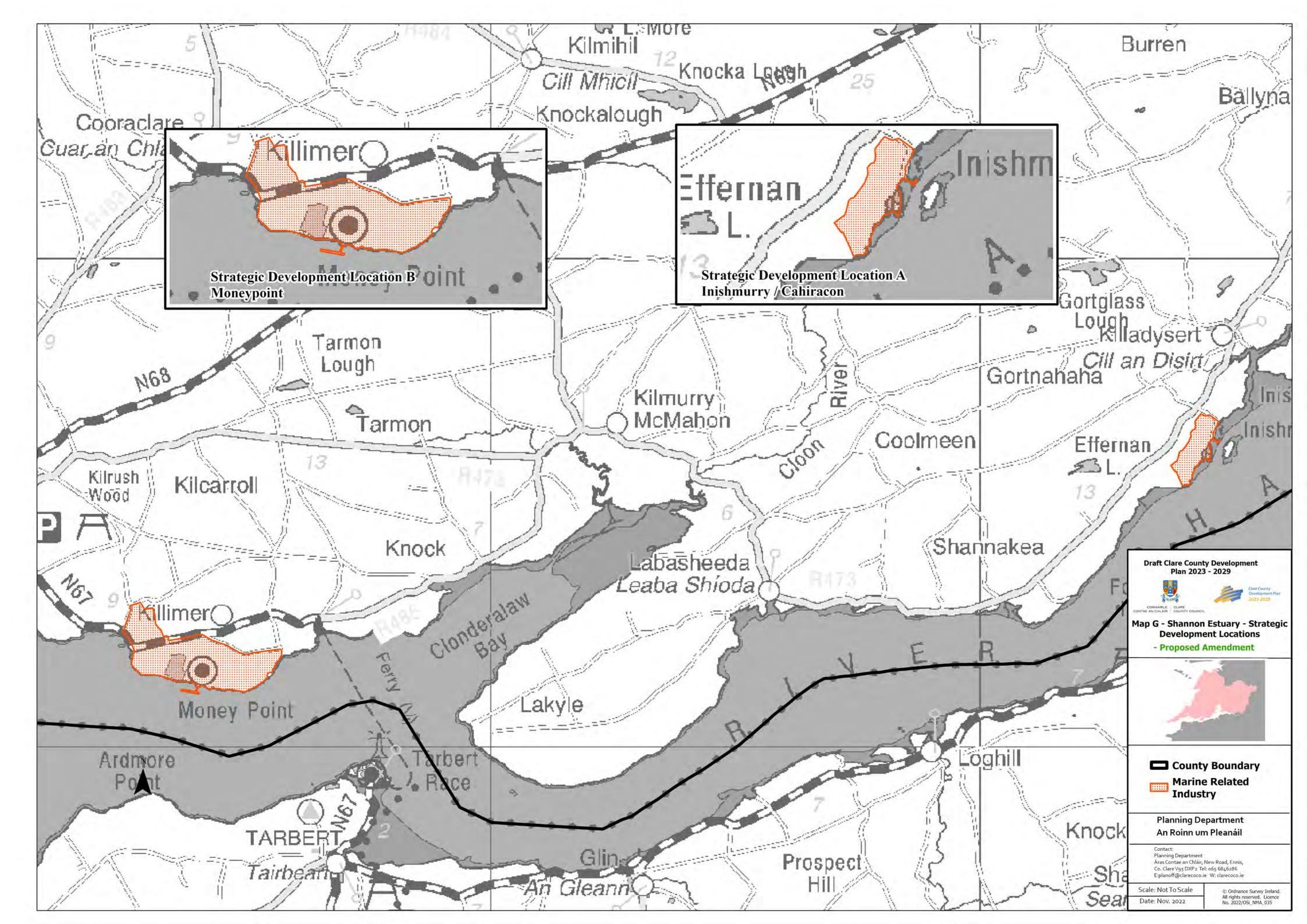


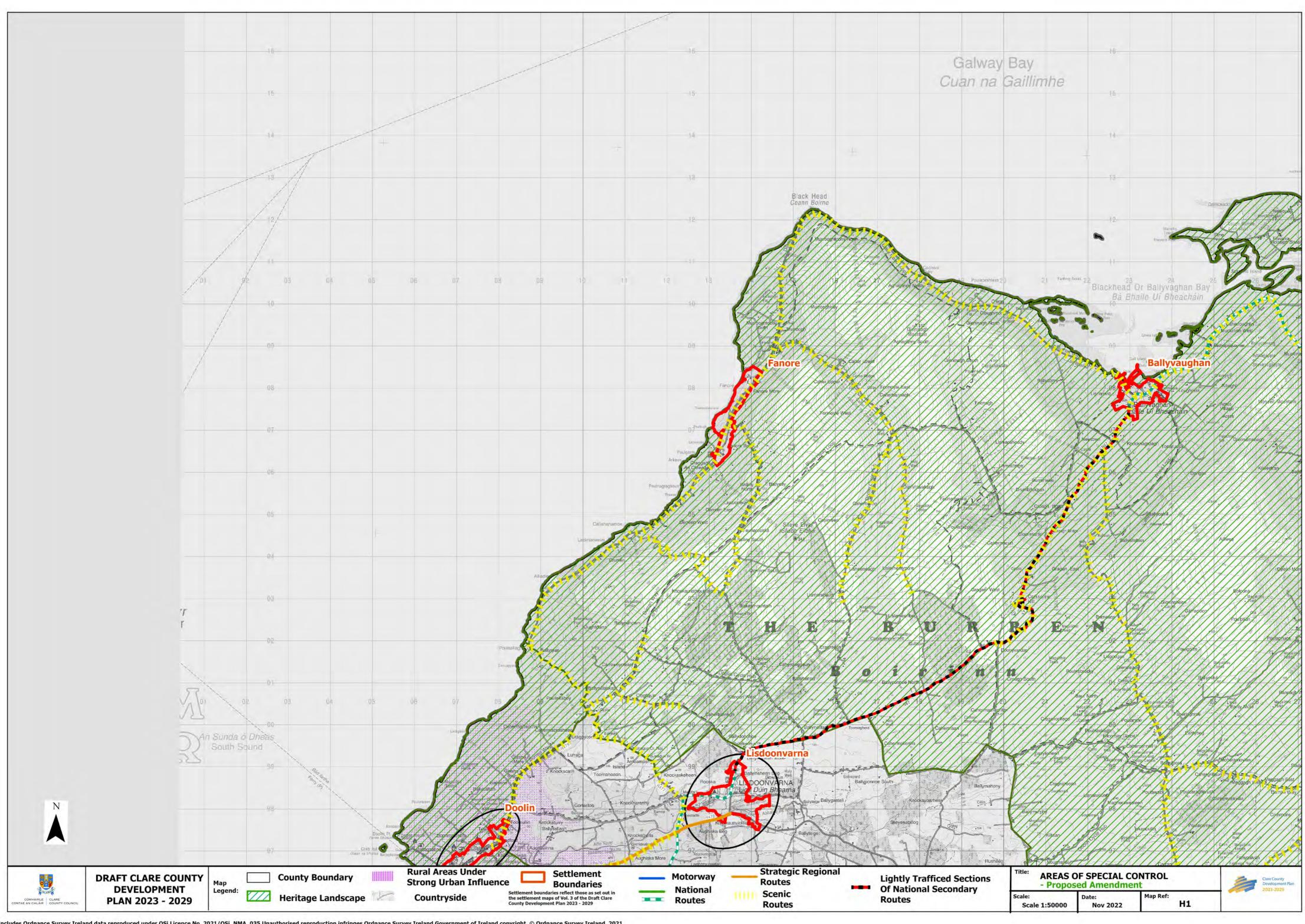


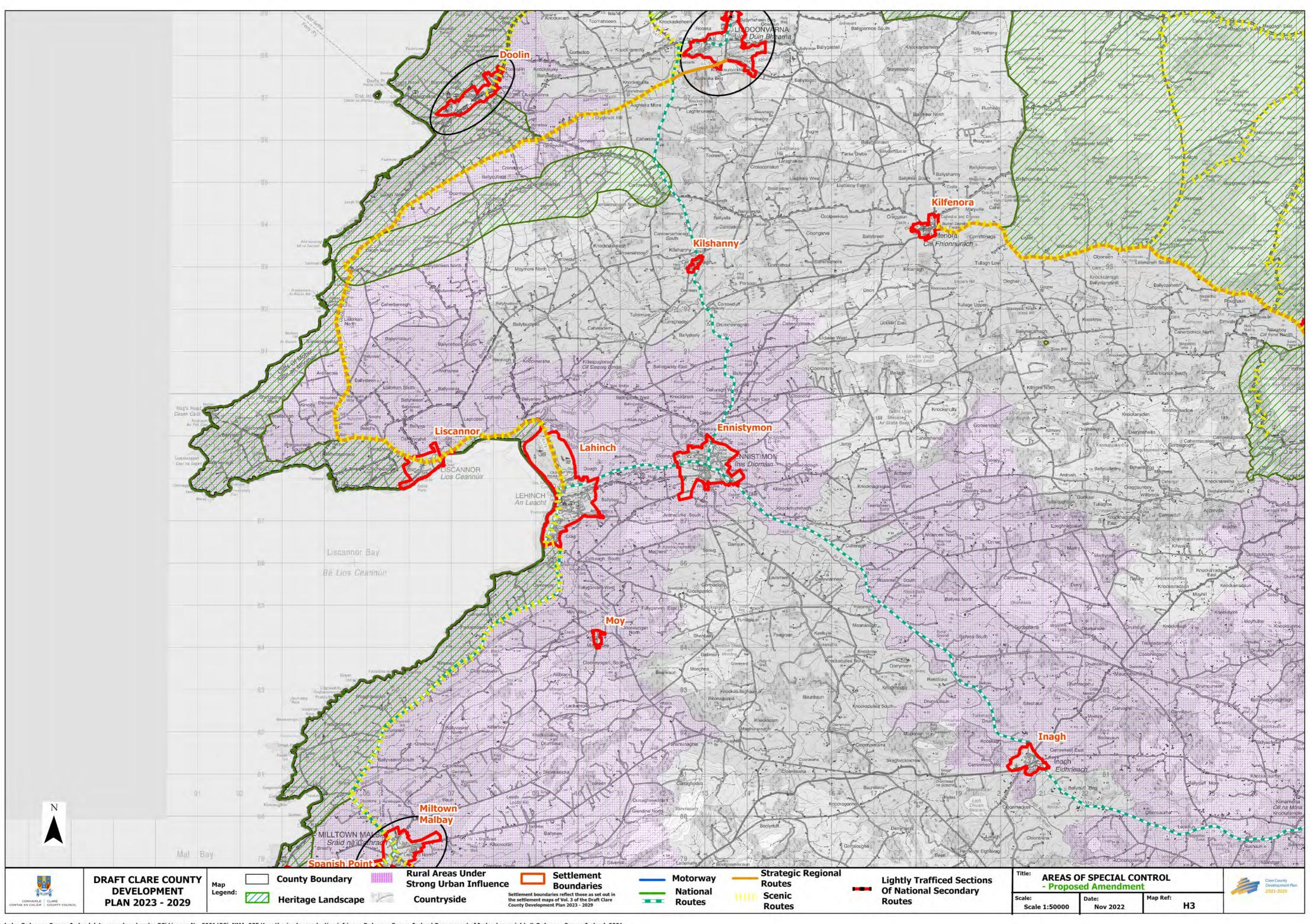


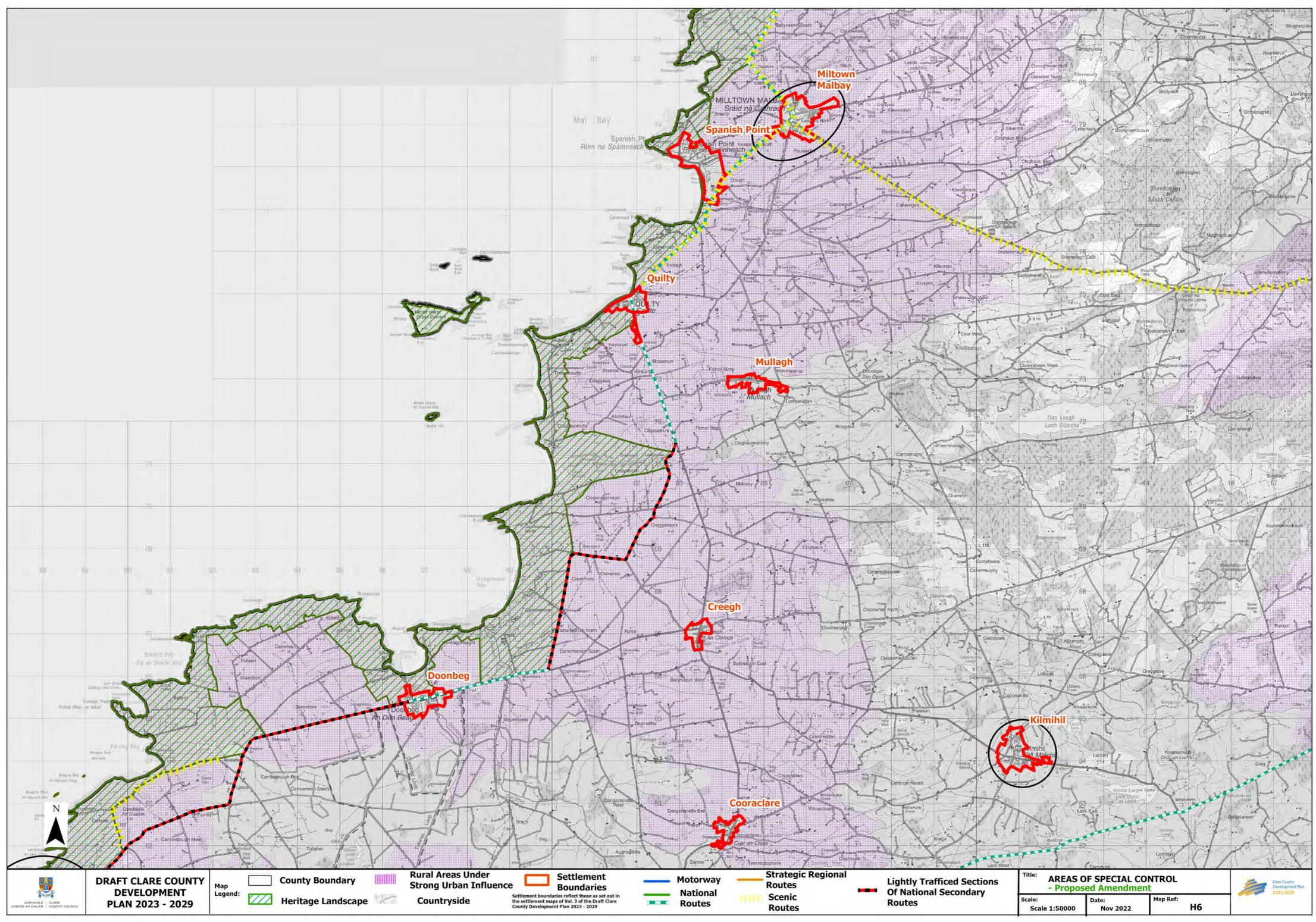


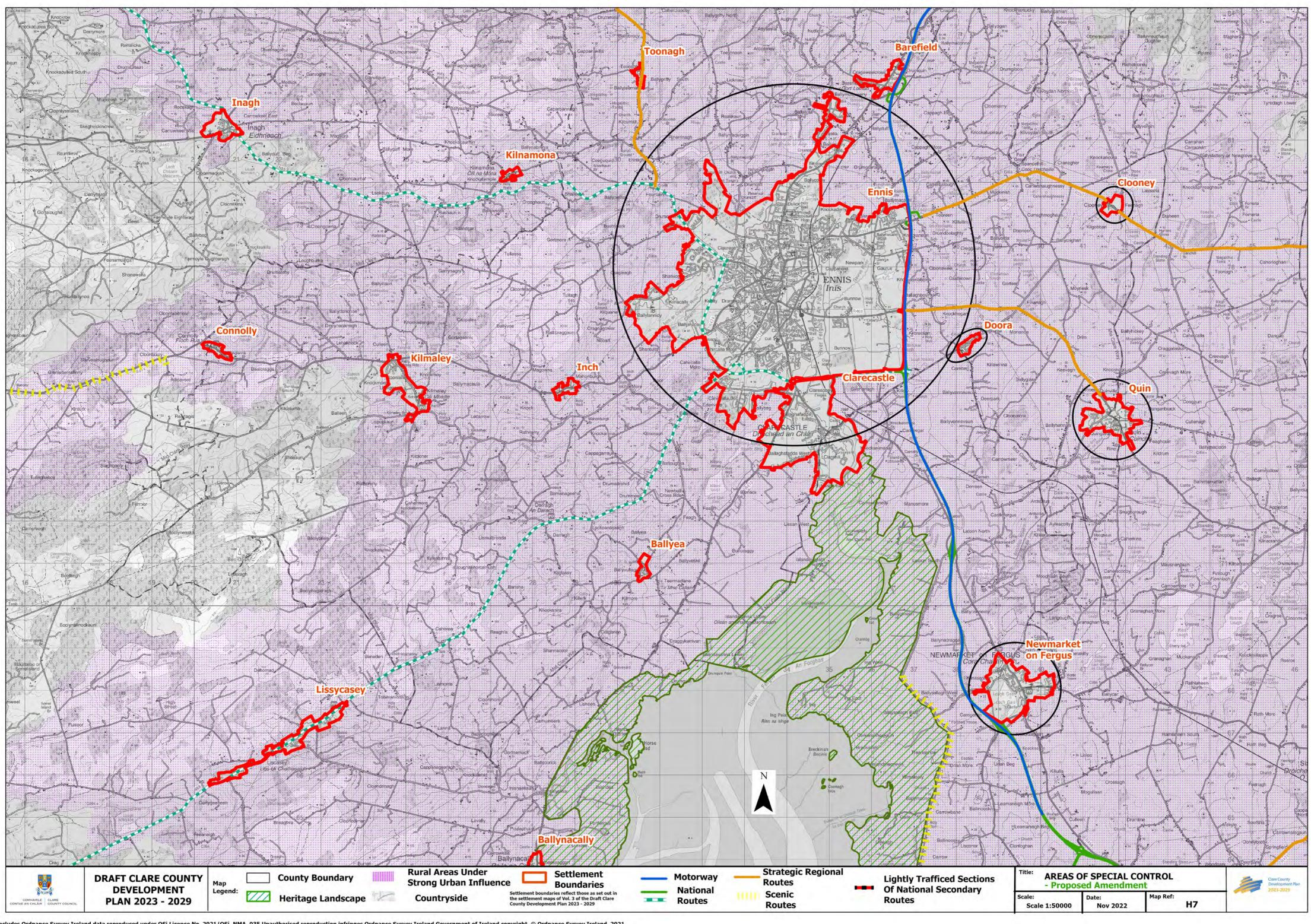


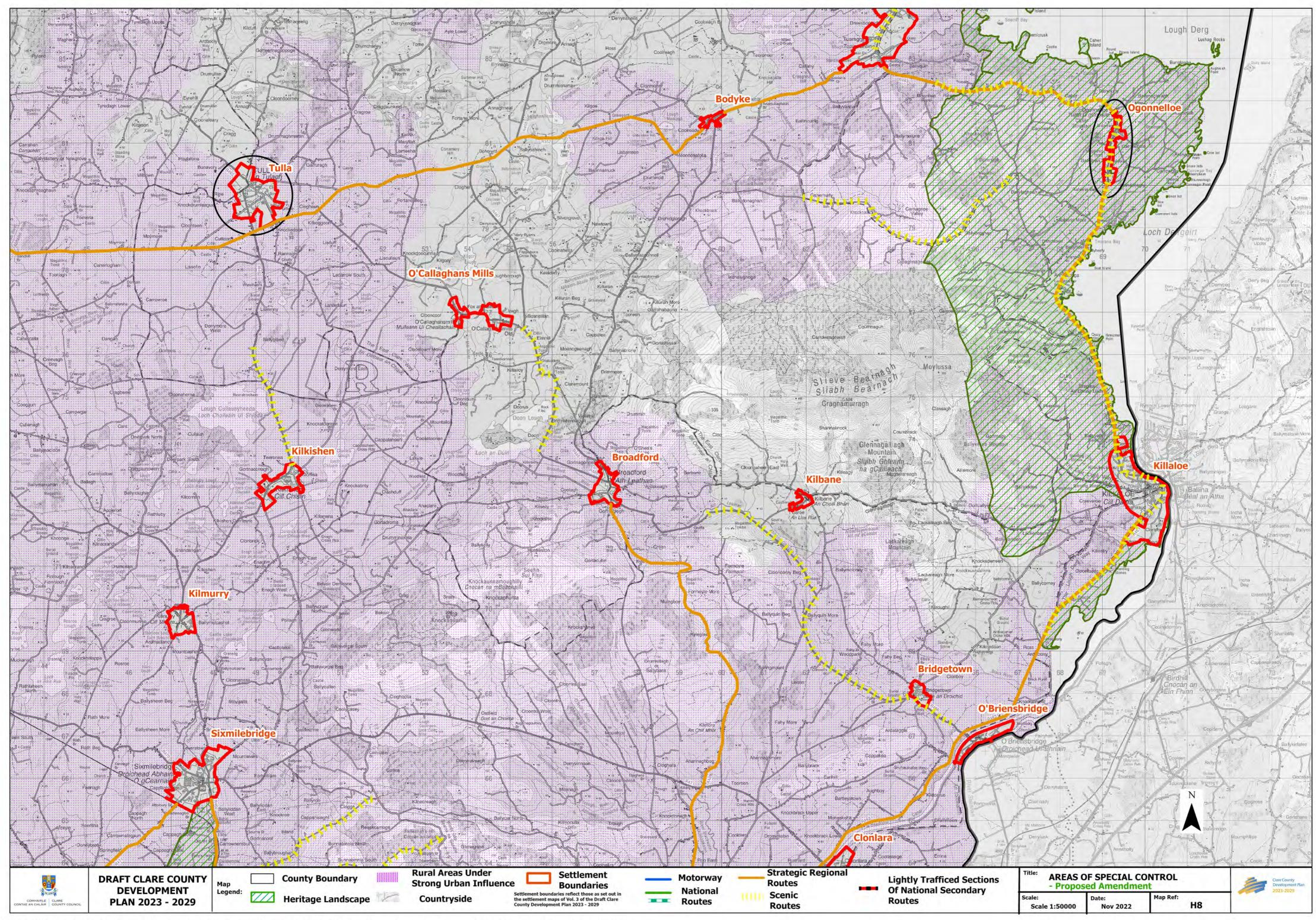


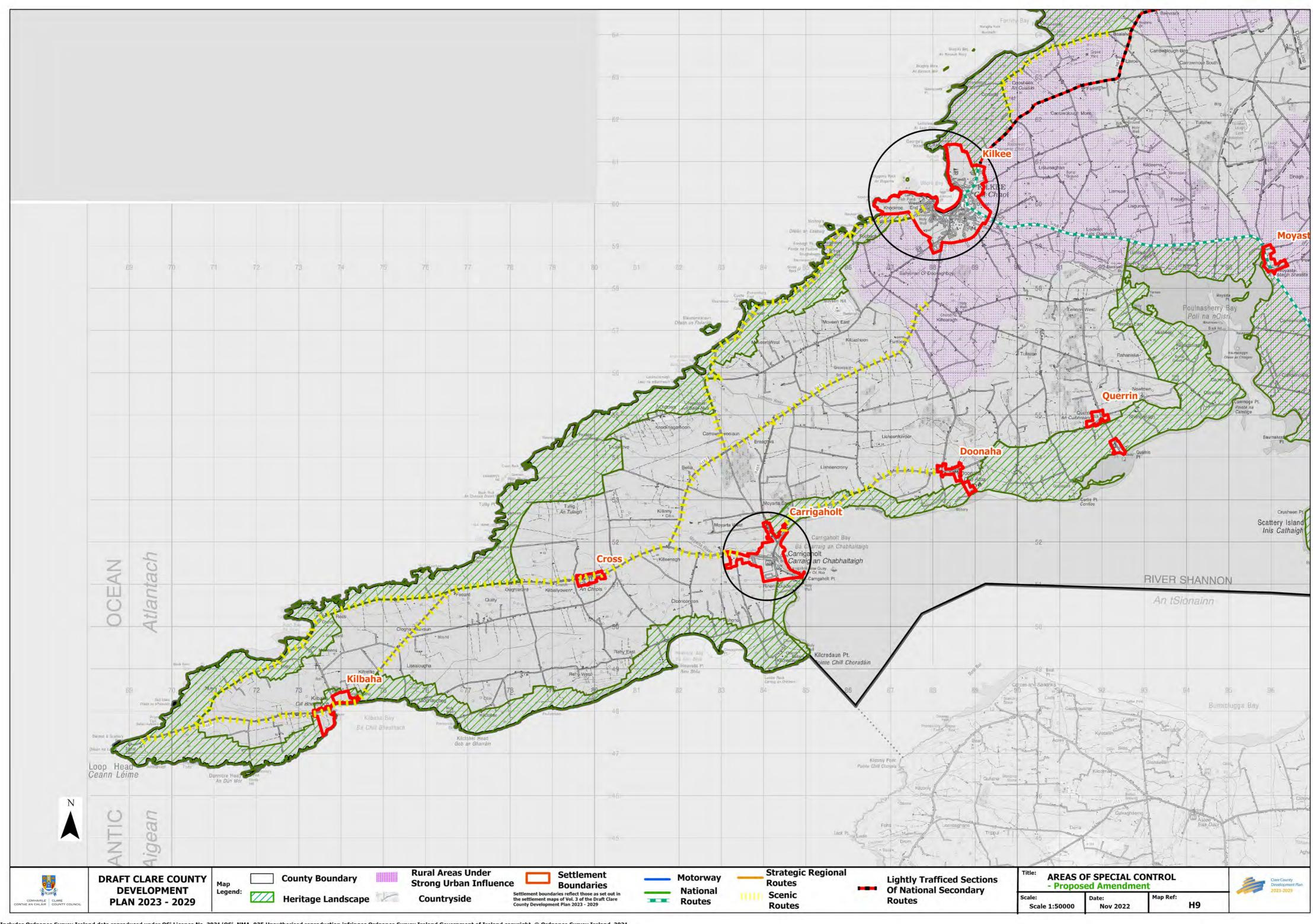


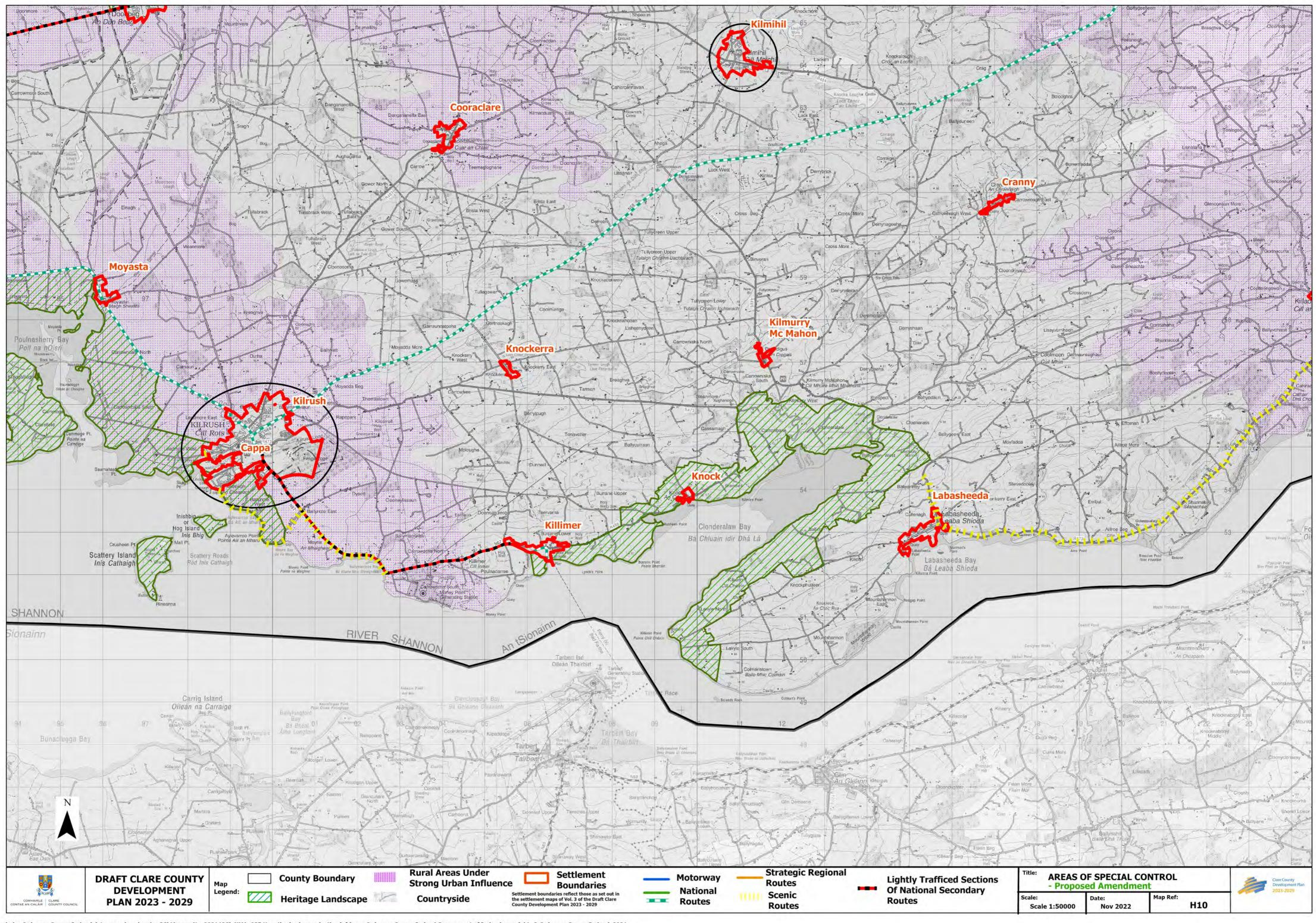


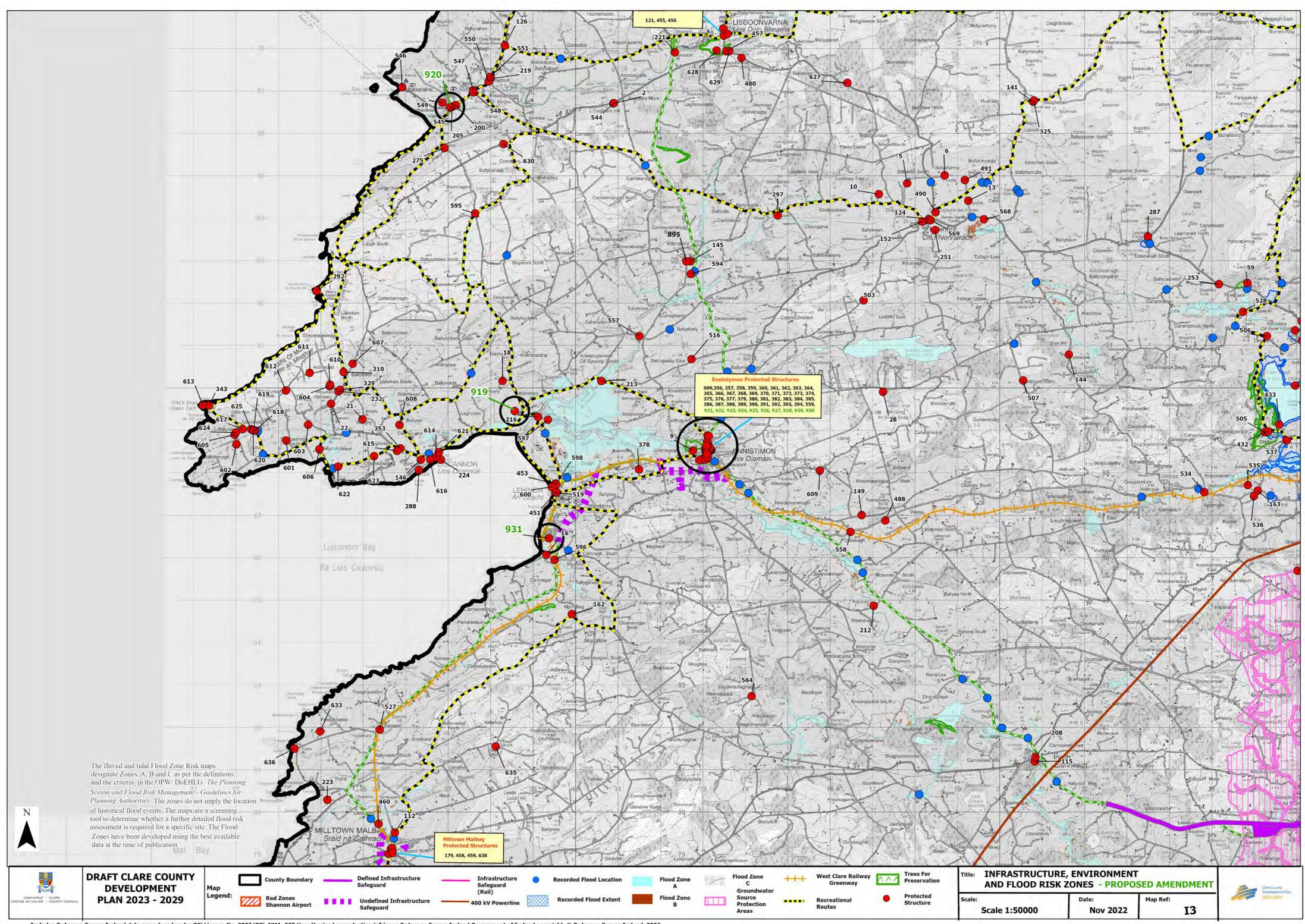


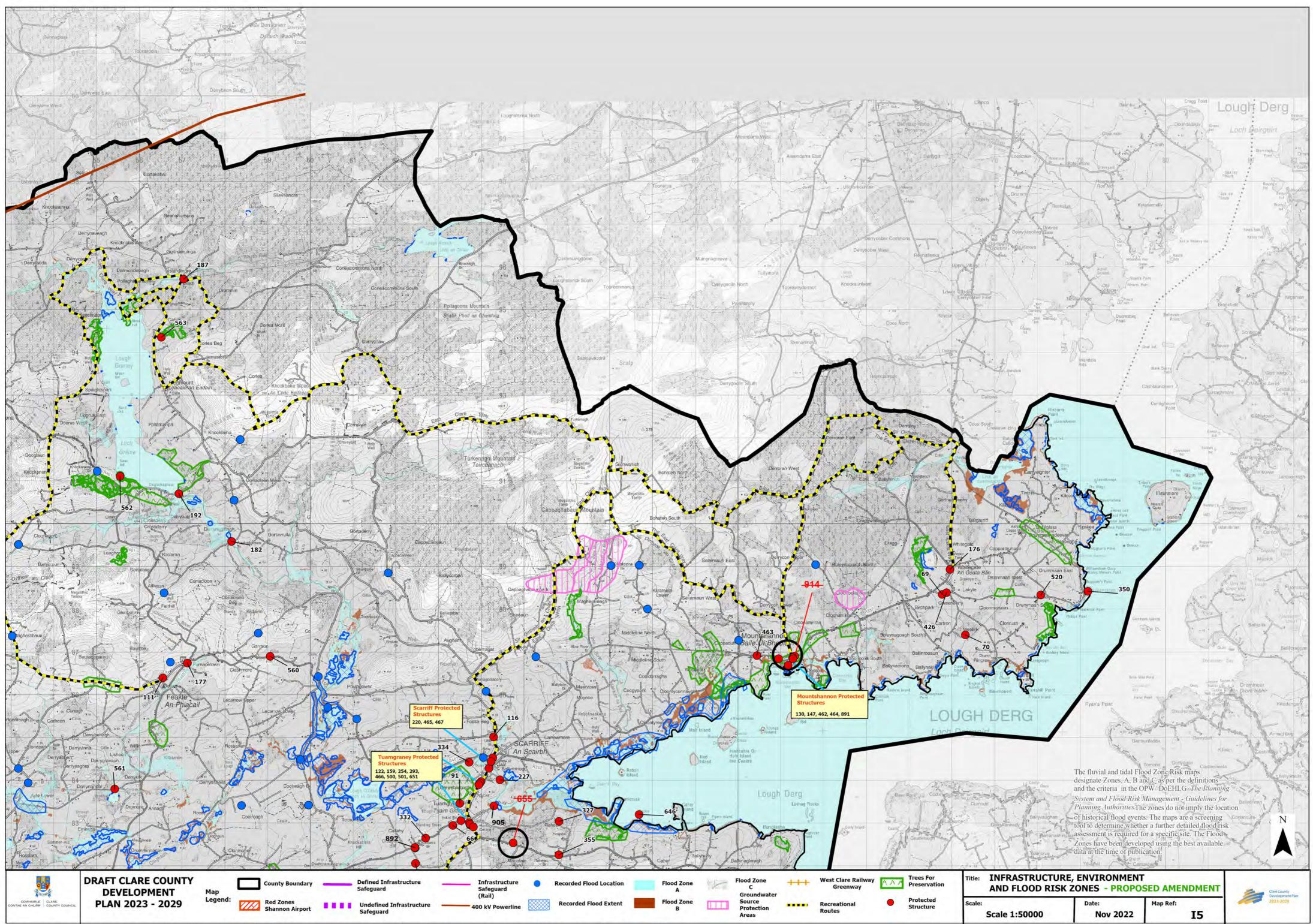


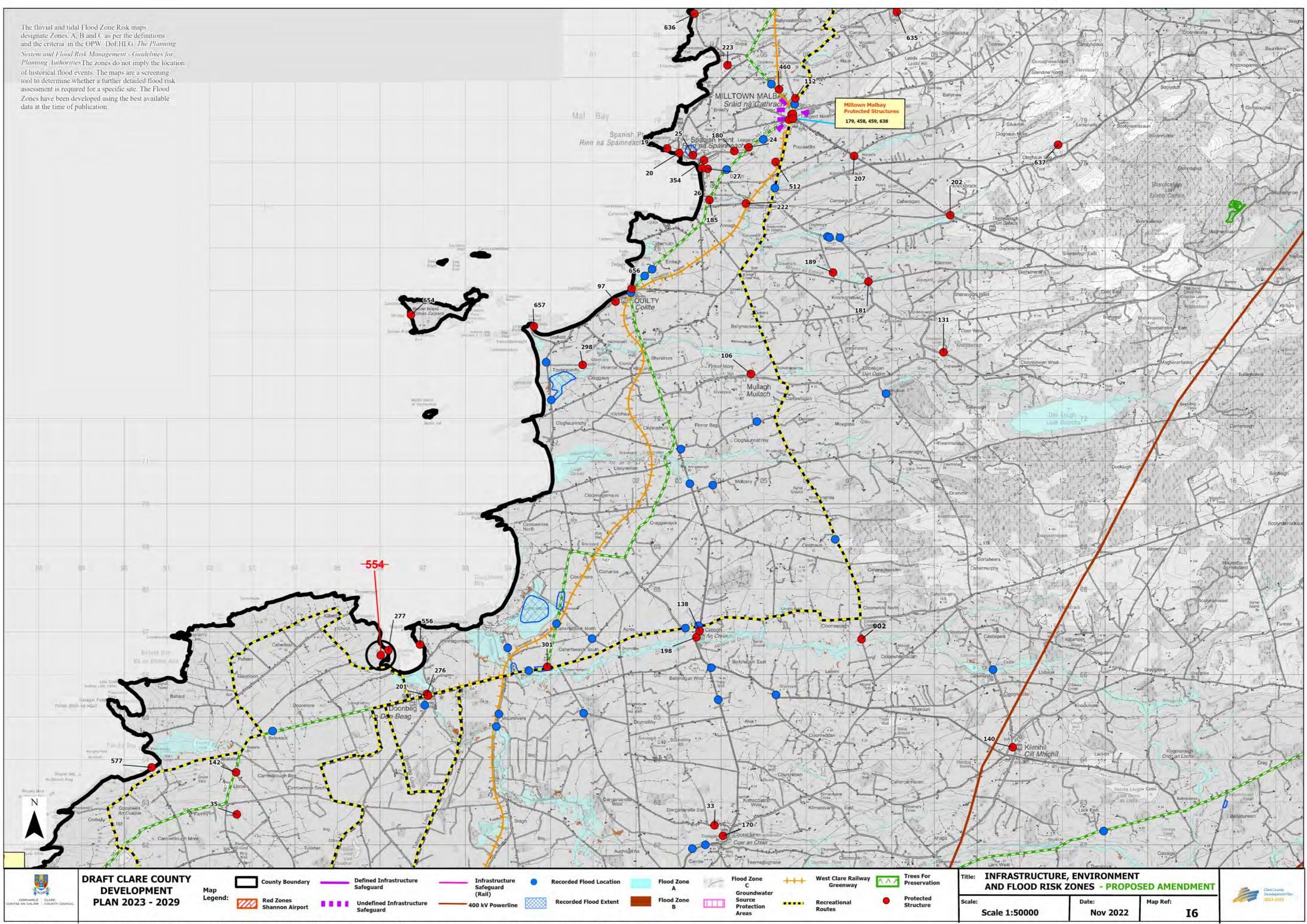


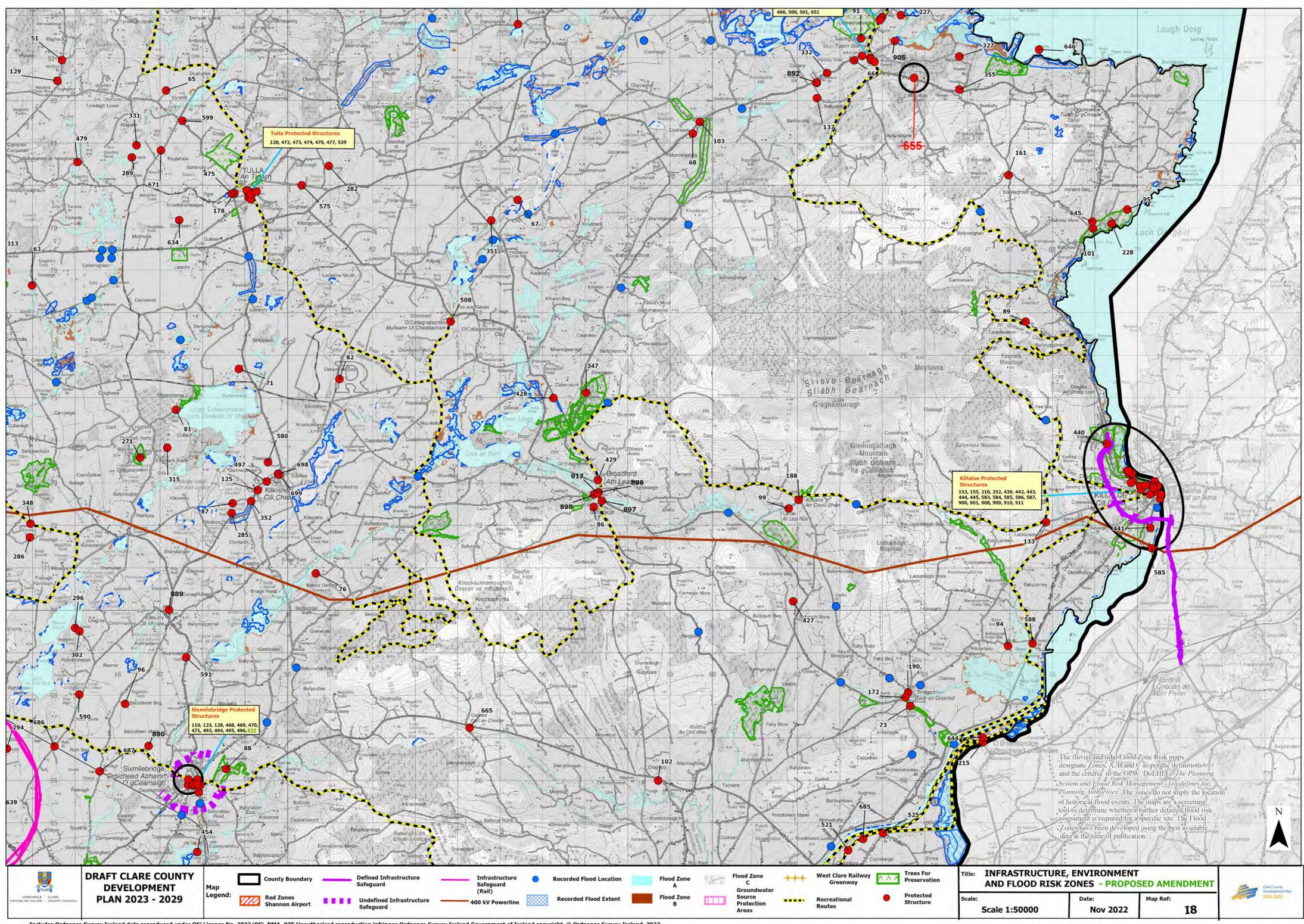


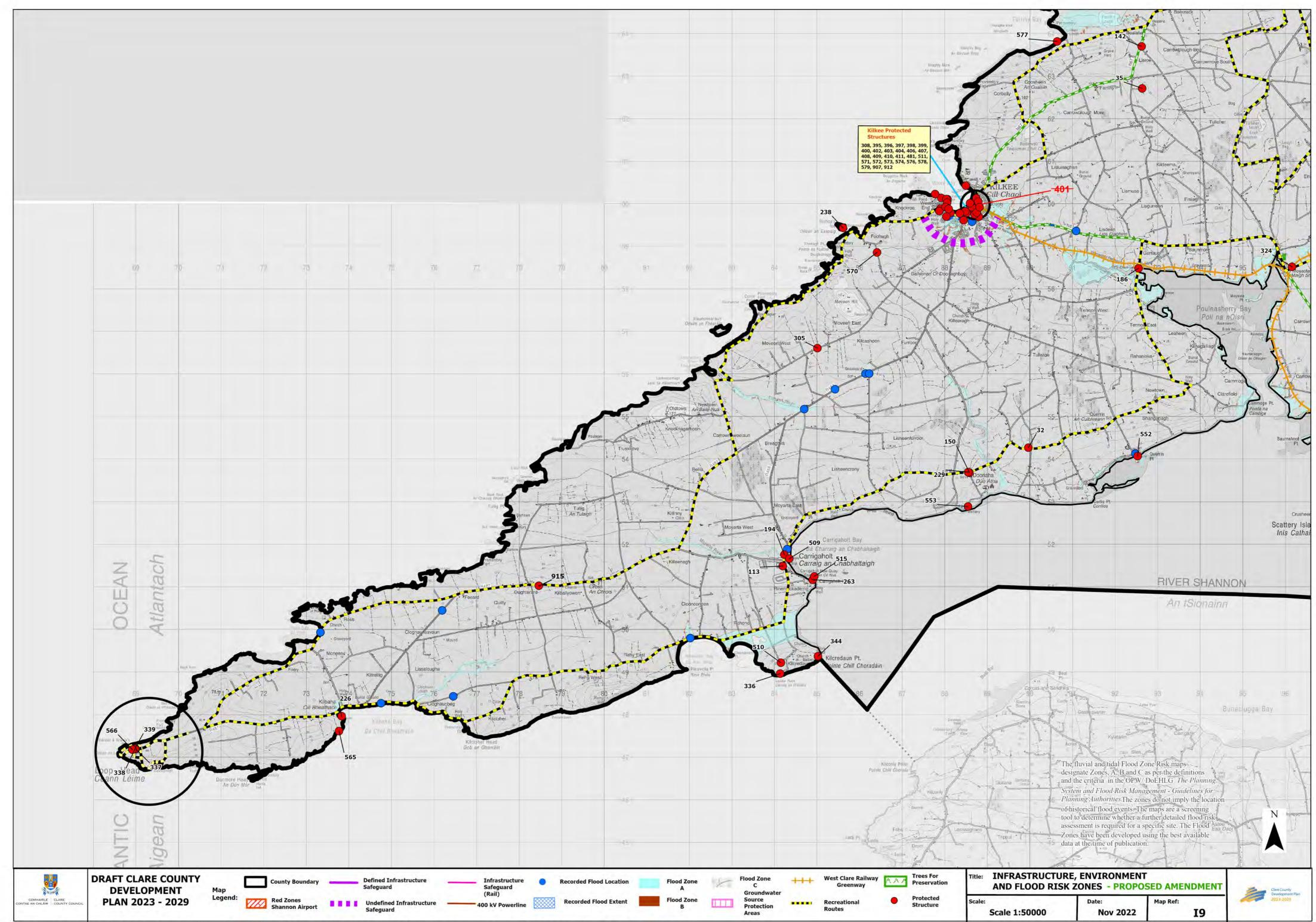














COMHAIRLE | CLARE CONTAE AN CHLÁIR | COUNTY COUNCIL

> Áras Contae an Chláir New Road, Ennis County Clare V95 DXP2 www.clarecoco.ie