

# **Draft Clare CDP 2023-2029 - Public Consultation Portal**

Submitted By: Anonymous user

Submitted Time: March 28, 2022 3:58 PM

### Name

Patrick Aherne & Sean Conway

# Address

**Email Address** 

chairperson.smithobriens.clare@gaa.ie

# **Please confirm your Email Address**

chairperson.smithobriens.clare@gaa.ie

# Volume 1

Core Strategy, Settlement Strategy and Housing

# Volume 3(a) Ennis Municipal District Written Statements and Settlement Maps

## Volume 3(b) Shannon Municipal District Written Statements and Settlement Maps

## Volume 3(c) Killaloe Municipal District Written Statements and Settlement Maps

Killaloe

# Volume 3(d) West Clare Municipal District Written Statements and Settlement Maps

### **Associated Documents**

Volume 8 Clare Housing Strategy

### **Environmental Reports**

None of the above

# **Your Submission**

As per Liam Conneallys discussion on the draft Clare County development plan, there is an aim to provide sufficient zoned land, for 4,500 house over the time frame of the draft plan 2023 – 2029. Upon which the council "will rely heavily on sites within those towns, coming forward for development." As Chairperson & Secretary of Smith O Briens GAA & Camogie club, we hereby submit a proposal of interst in rezoning 2 separates parcels of land from recreational use to residentail use. These site are as per the attached document and part of Folios CE10145 & CE115F. These sites are directly adjacent to key public services and amenities in an urban environment; such as mains water, sewage, shops schools etc. Rezoning of these plots would allow Killaloe to help meet Clare County Councils stated population increase of 18,000 by 2031 in a sustainable and "10 minute town" friendly manner and aligns with the Governments "Town Centre First" policy initiative. We hope to discuss these proposal in due course. Regards, Patrick Aherne & Sean Conway

# **Location Map**



Earthstar Geographics | Esri, FAO, NOAA

Powered by <u>Esri</u>

# **Upload Files**

SOB-GAA-Clare-Development-Plan-2023-2029-Submission.docx, 4.93MB





As per Liam Conneallys discussion on the draft Clare County development plan, there is an aim to provide sufficient zoned land, for 4,500 houses over the time frame of the draft plan 2023 – 2029. Upon which the council "will rely heavily on sites within those towns, coming forward for development."

As Chairperson & Secretary of Smith O Briens GAA & Camogie club, we hereby submit a proposal of interst in rezoning 2 separates parcels of land from recreational use to residential use. These sites are as per the attached document and form part of Folios CE10145 & CE115F.

These sites are directly adjacent to key public services and amenities in an urban environment, such as mains water, sewage, shops schools etc.

Rezoning of these plots would allow Killaloe to help meet Clare County Councils stated population increase of 18,000 by 2031 in a sustainable and "10 minute town" friendly manner and aligns with the Governments "Town Centre First" policy initiative.

Signed,

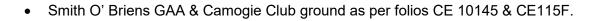
Patrick Aherne & Sean Conway Chairman Secretary

On behalf of Smith O'Briens GAA & Camogie Club Executive Committee

28/3/2022







#### Land Registry

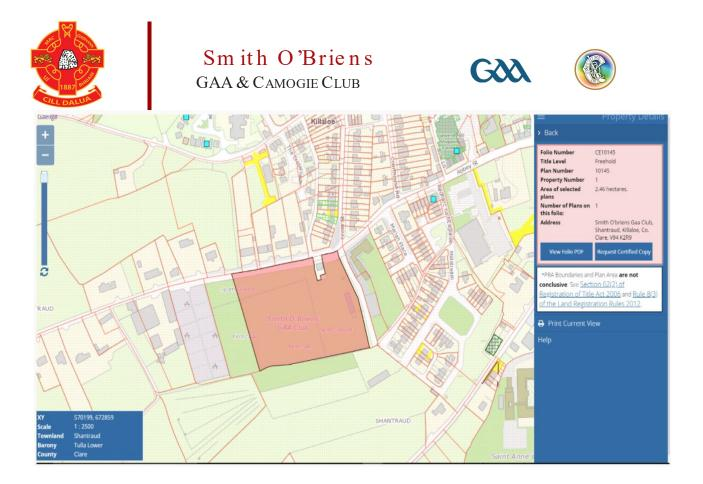
County Clare

Folio 10145

Register of Ownership of Freehold Land

Part 1(A) - The Property Note: Unless a note to the contrary appears, neither the description of land in the register nor its identification by reference to the Registry Map is conclusive as to boundaries or extent

No.	For parts transferred see Part 1(B) Description	Official Notes
1	The property shown coloured RED as Plan(s) 10145 on the Registry Map, containing 2.4635 Hectares, situate in the Townland of SHANTRAUD, in the Barony of TULLA LOWER, in the Electoral Division of KILLALOE.	From L.R.52/22101
	The registration does not extend to the mines and minerals.	



#### Land Registry

County Clare

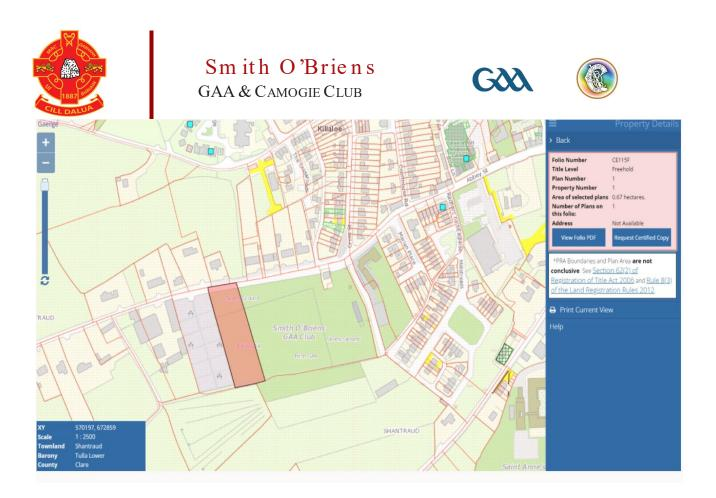
#### Folio 115F

#### Register of Ownership of Freehold Land

Part 1(A) - The Property Note: Unless a note to the contrary appears, neither the description of land in the register nor its identification by reference to the Registry Map is conclusive as to boundaries or extent

No.	For parts transferred see Part 1(B) Description	Official Notes
1	The property shown coloured RED as Plan(s) 1 on the Registry Map, situate in the Townland of SHANTRAUD, in the Barony of TULLA LOWER, in the Electoral Division of KILLALOE.	From Folio CE14158
	The registration does not extend to the mines and minerals.	

Smith O'Briens GAA & Camogie Club | Shantraud, Killaloe, Co. Clare secretary.smithobriens.clare@gaa.ie | secretary.smithobriens.clare@camogie.ie chair person. smithobriens. clare@gaa.ie



We seek to propose the potential rezoning of land from recreational to residential as per the two below subplots of above folios. Proposal A




### Sm ith O'Briens GAA & CAMOGIE CLUB



0.185ha

Killaloe Family Practice




**Proposal B** 

Smith O'Briens GAA & Camogie Club | Shantraud, Killaloe, Co. Clare secretary.smithobriens.clare@gaa.ie | secretary.smithobriens.clare@camogie.ie chairperson.smithobriens.clare@gaa.ie



# Sm ith O'Briens GAA & CAMOGIE CLUB





Site dimensions: Approx 125mts x 135x 25mts x 35mts ~ 3800m2 ~ 0.95 acre

Smith O'Briens GAA & Camogie Club | Shantraud, Killaloe, Co. Clare secretary.smithobriens.clare@gaa.ie | secretary.smithobriens.clare@camogie.ie chairperson.smithobriens.clare@gaa.ie